

STAGE SETUP MANUAL SS12 ACHNADRISH

11TH - 13TH OCTOBER 2024



#MUSTBEMULL #MULLRALLY













Introduction

This setup guide is intended to show the main features required to set up the stage safely and in accordance with Motorsport UK requirements as set out in the Motorsport UK Yearbook 2024 (updated 1-03-24) sections 28 and 29, and in particular Stage Rally Safety Requirements (edition 6), the Mull Rally Safety Manual and any directions from senior officials of the event.

Junction numbers and warning arrows.

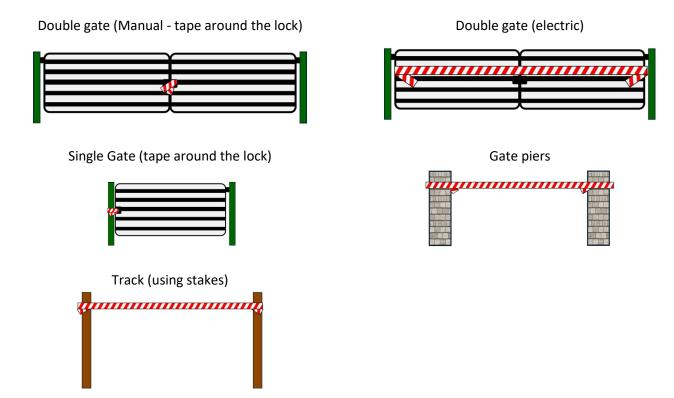
Every post unless immediately following another should have a warning arrow and junction number placed 100m (+/- 10m) before the post.

Gateways

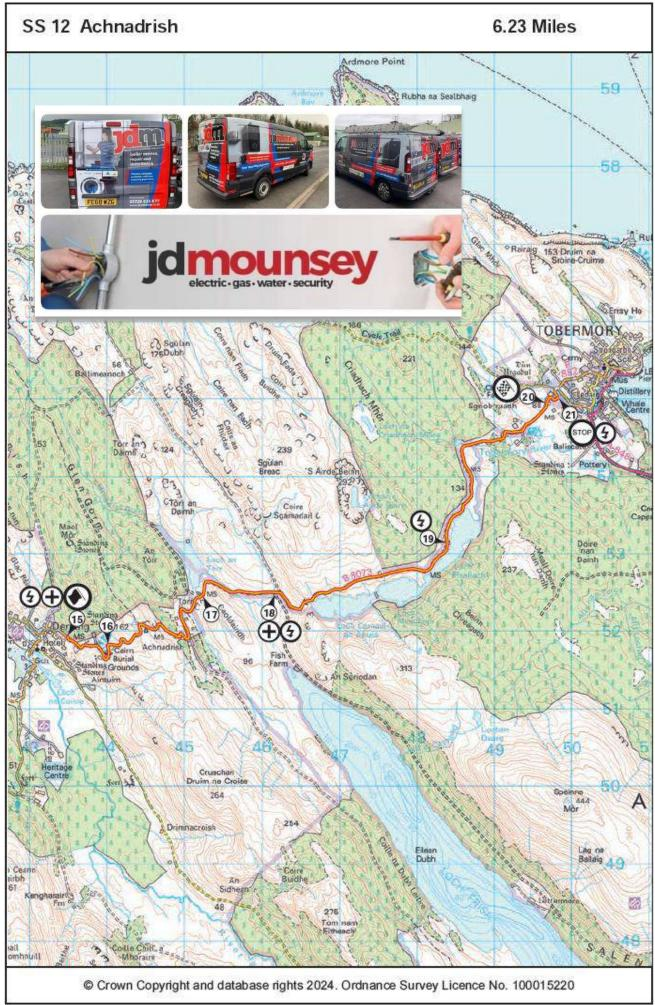
All gateways, paths, tracks and access to the rally route should be clearly taped with red/white tape. Appropriate warning signs (As per Stage Rally Safety Requirements) should be positioned approaching the route.

There may be more gates/paths/tracks that are not necessarily depicted in this setup book, but <u>all</u> will need the necessary signage and tape:-

Some taping examples:



All setup crews should consult the stage commander, if in doubt as to how the gate/track should be taped and which signs to use.



4.0			Stage Commander		Kenny Wilson
17	ACHN	ADRISH	Deputy Stage Comm		Aaron Ferguson
1 4	7 (3) 11 (7	er			
	LOCATION	ON DETAILS		MARSH	AL REQUIREMENTS
POST	LOCATION	WHAT 3 WORDS	MAP REFERENCE	MANDATORY	PREDICATED MARSHALS
ARRIVAL		highlight.swells.wiping			2
START Line 15	Kilmore Terrace	lipstick.annotated.crisis	NM 43216 52041	MR	4
Post 15A	Old Grave Yard	playoffs.shudders.witless	NM 43670 51770		2
Post 16	Dervaig Hairpins	excavated.flipping.gates	NM 43998 51840	MR	2
Post 17	Loch Torr	stocky.headsets.arrives	NM 45206 52447		2
Post 18	Fish Farm Entrance	fabricate.shippers.indirect	NM 46210 52488	MR	1
Post 19	Boat House	primary.blasted.sidelined	NM 48373 53119	MR	1
Post 19A	Newdale	skid.shiver.tunnel	NM 49254 54546		2
FLYING FINISH P20	Bakery Corner	lost.dragonfly.elated	NM 49661 54892		2
Post 20A	Entrance into Spec Area	lost.dragonfly.elated	NM 49661 54892		2
STOP Line P21	Corner before Glengorm X road	headache.foam.wimp	NM 49831 55011	MR	3
		·		5	23

Post	Miles		Information		Predicted
No.	Total	Inter	Information		Marshals

Road closure

Add warning board down road between Bellachroy Hotel and Dervaig Hostel



Arrival



At passing place on outside of bend. Warning board 100m before.

Notice C and SC on approach.

PM 2



Post	Miles		Information		Predicted
No.	Total	Inter	Information		Marshals

P15 ③ ①	0.00	0.00	Start Park rescue/recovery/marshals in cul de sac on R. Radio in passing place. Tape gateway on right after house (not visible here)		PM 4
---------------	------	------	---	--	------



P15A

0.2

Kilmore Graveyard – tape 2 gates on R.
Popular spectator point - Yellow/black tape 3m inside wall – red/white along verge with notice B.
2x Notice A and SC inside graveyard.



Post	Miles		Information	Predicted
No.	Total	Inter	information	Marshals

0.24 0.04

Tape off house on left from field gate before to vehicle gate after.

///reporters.plates.instead



0.34

0.1

Tape opening on L

///competing.slides.homeward



Post	Miles		Information	Predicted
No.	Total	Inter	Information	Marshals

Tape off gate on right and post notice Bs on outside of corner

O.44

O.1

Tape off gate on right and post notice Bs on outside of corner

Tape off area on inside of hairpin from corner approx. 20m

along each side and post notice B inside.


///fade.otter.musical



P16 0.57 Entrance taped off. Tape 10m back from road, notice B in front. Advance arrow 100m before with post number. Notice A and SC to be displayed ///excavated.flipping.gates



Post	Miles		Information	Predicted	1
No.	Total	Inter	iniormation	Marshals	l



			•	•	•	
Post	Miles		Information			Predicted
No.	Total	Inter	Information			Marshals

1.06 O.09 Gun Club Entrance
Tape and notice B in

Tape and notice B in front of gate

Tape off area inside Hairpin and post notice B inside

///hydration.fame.flicked



Tape small quarry on left. ///fearfully.tornado.cassettes

1.26

0.2


Tape inside of hairpin and post notice B inside and around outside of hairpin.



Post	Miles		Information	Predicted
No.	Total	Inter	IIIIOIIIIatioii	Marshals

1.46 Tape inside of hairpin and post notice B inside and around outside of hairpin.

///replaces.snowy.typified



1.52 0.06

Tape inside of hairpin and post notice B inside
Tape around outside of hairpin and post notice B



Post	Miles		Information	Predicted
No.	Total	Inter	illormation	Marshals

Achnadrish House Hotel

1.62

0.1

Tape inside hairpin and outside of bend – notice B behind tape and in Hotel gateway. ///shrub.this.trainer

Tape house entrance after bend ///optimists.swam.transmits



1.82 0.2 Tape off gate on L ///boom.performed.emperor



Post	Miles		Information	Predicted
No.	Total	Inter	illormation	Marshals

1.86 0.04

Tape across track, around outside and inside of bend. Notice B as shown.

///plot.sweeping.jousting



1.94

0.08

Tape entrances on L and R



Post	Miles		Information	Predicted	1
No.	Total	Inter	iniormation	Marshals	l

Loch Torr Marshal parked in forestry road on left, at least 30m from the stage. (track is below stage level) Road taped off.


Notice C and SC facing people walking towards stage 30m along forestry road.

Advance arrow 100m before with post number

///stocky.headsets.arrives



2.86 0.3 Tape off layby.
///snack.headers.magical



Post	Miles		Information	Predicted
No.	Total	Inter	information	Marshals

P18

2.86

0.73 Fish Farm – Loch Frisa
Radio/recovery/rescue

Radio/recovery/rescue park on Forest track on R. Tape tracks on R and L. Warning board, arrow and post no 100m before.

///fabricate.shippers.indirect

PM 1



3.26

0.4

Tape track on L
///hotel.until.pheasants



Post	Miles		Information	Predicted
No.	Total	Inter	Information	Marshals

3.36 0.1 Tape gate on L



3.86 0.5 Former Tumbledown House. Tape gates. ///rollover.hostels.young



Post	Miles		Information	Predicted
No.	Total	Inter	Information	Marshals

Tape off gravel area on L. 4.06 0.2 ///estimate.twee.warthog





4.52 0.46

Boat House

Radio board and arrows as shown – warning arrow and board 100m ahead. Tape opening on L – park well back..


///primary.blasted.sidelined



PM 1

Post	Miles		Information	Predicted	l
No.	Total	Inter	Information	Marshals	l

4.92 0.4 Tape gate on R ///inferior.subplot.linen



5.32 0.4 Tape opening on L ///ecologist.blurs.faces



Post	Miles		Information	Predicted
No.	Total	Inter	Information	Marshals

5.42 0.1 Tape opening on L

///escapes.chilled.excellent



5.62 0.2 Tree Bend

Tape inside of bend, with notice B.

///duos.backers.remarks



Post	Miles		Information	Predicted
No.	Total	Inter	illormation	Marshals

5.69 Tape around outside of bend. Notice B at intervals. Direct spectators to high ground above road on L. ///excellent.fillings.panels



5.72 0.03 Tape quarry on L ///kickbacks.sweat.woes



Post	Miles		Information	Predicted	1
No.	Total	Inter	iniormation	Marshals	l

P19A

5.92

Tobermory Campsite (Newdale)
Red/white tape along fenceline as shown, notice B at intervals.
///floating.promising.pythons
Second photo – tape gate on L, continue tape/signs as above on campsite side ///purse.muffin.things





Pos	t	Miles		Information		Predicted
No.		Total	Inter	IIIIOIIIIatioii		Marshals

6.01 0.09 Tape track on R

///surpasses.appeal.singers




6.04 Tape 2 driveways on L.

Notice B on outside of bend



			,		,		
Post	Miles		Information			Predicted	
No.	Total	Inter	IIIIOIIIIatioii			Marshals	




Post	Miles		Information	Predicted
No.	Total	Inter	Information	Marshals

6.12 0.02

Tape gate on R. Flying finish warning boards and post no 20m before.

///outer.opened.minute



P20




6.13 0.01

Flying Finish – (just after) Bakery Corner Timekeepers to park as indicated (possible need for 4x4).

///lost.dragonfly.elated

PM 2



Pos	t	Miles		Information		Predicted
No.		Total	Inter	IIIIOIIIIatioii		Marshals

Spectator Area Entrance

See aerial view for full detail

///shorthand.enhanced.curable

PM 4



P21



6.29 0.16

Stop Line – Corner before Glengorm X-roads

Marshals and radio park in field entrance on R (or passing place 30m after).

Countdown boards equidistant from FF location, **ensure visible before corners**

///headache.foam.wimp

PM 3



Pos	t	Miles		Information	Predicted		
No.		Total	Inter	Information			Marshals

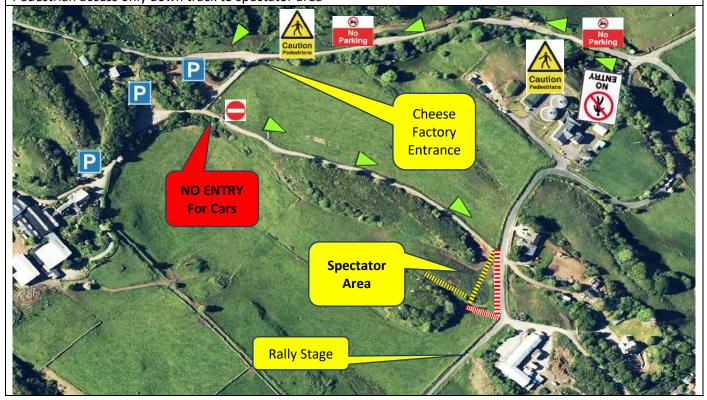
Glengorm crossroads
Road closed, notice D and no pedestrians sign on exit from stage.
Spectator arrow, no parking and Caution pedestrian signs on
Glengorm Castle road to access road to Cheese Factory
///providing.tender.yachting



Access route to spectator area from GlenGorm crossroads.

Green arrows and Caution signs along the road to cheese factory turning from GlenGrom crossroads Parking in 3 areas as shown.

Pedestrian access only down track to spectator area



Post	Miles		Information	Predicted
No.	Total	Inter	Information	Marshals

P20A Spectator area detail. Delineate last 20m of approach track with white/red tape. Green direction arrows as shown B B B Tape along fenceline Crew B Security Trans